# Annual Progress Report to the WV Joint Legislative Oversight Commission on State Water Resources

**West Virginia Department of Environmental Protection** 

**Water Use Section** 

December 6, 2016



By:

Brian A. Carr, P.G.
Program Manager
Water Use Section




#### Plan History


The Act Originally passed on March 13, 2004.

On March 8, 2008, Senate Bill 641 passed amending the Act and renaming it the Water Resources Protection and Management Act (The Act).

The Water Use Section was created in July 2008 to accomplish the additional requirements of the Act.

The West Virginia Water Resources Management Plan was submitted on November 22, 2013 and was adopted as part of Senate Bill 373.







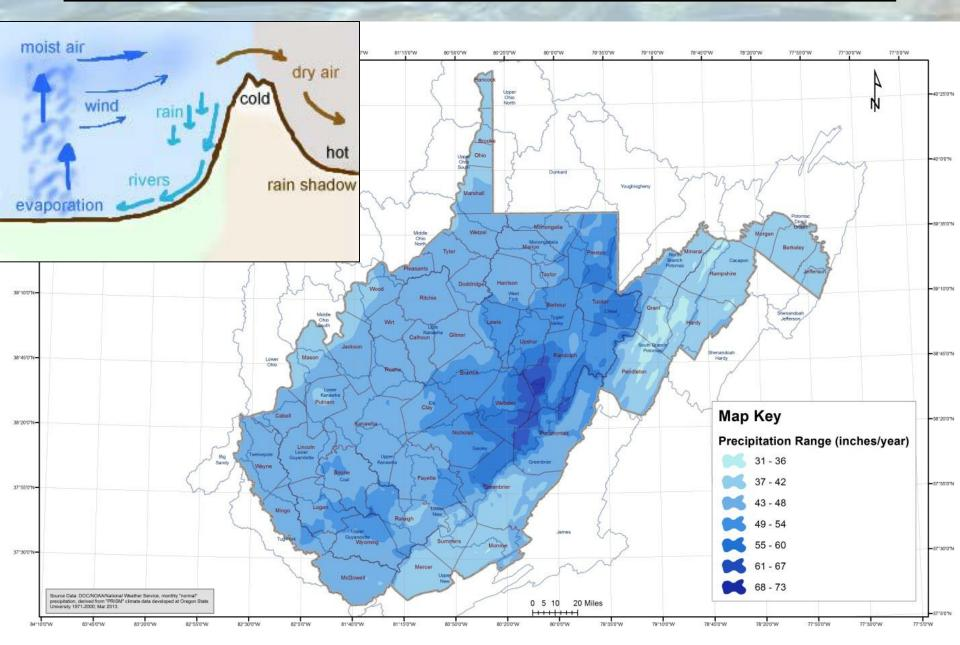
### Why collect water use data?

- The Act identified the need for the protection and conservation of our state's water resources.
- It recognizes that a comprehensive assessment of the availability and use of our states water will benefit the citizens of West Virginia: WV Code §22-26.

#### **West Virginia Water Facts**

- ➤ We average 44 inches of precipitation per year
- The record precipitation event in WV is 19.5" in 2 hours at Rockport in July of 1889 (Last June's event was 10" in 8 hours)
- ➤ Maximum storage of lakes 1 trillion gallons
- > Estimated mine pool storage 1.5 trillion gallons
- ➤ Large Quantity Users withdraw approximately 828 billion gallons each year (not including Hydroelectric)
- ➤ Based on USGS consumptive use coefficient's, 7.5% of the LQU water is consumed (most likely higher)
- > We have 54,961 total stream miles in our state

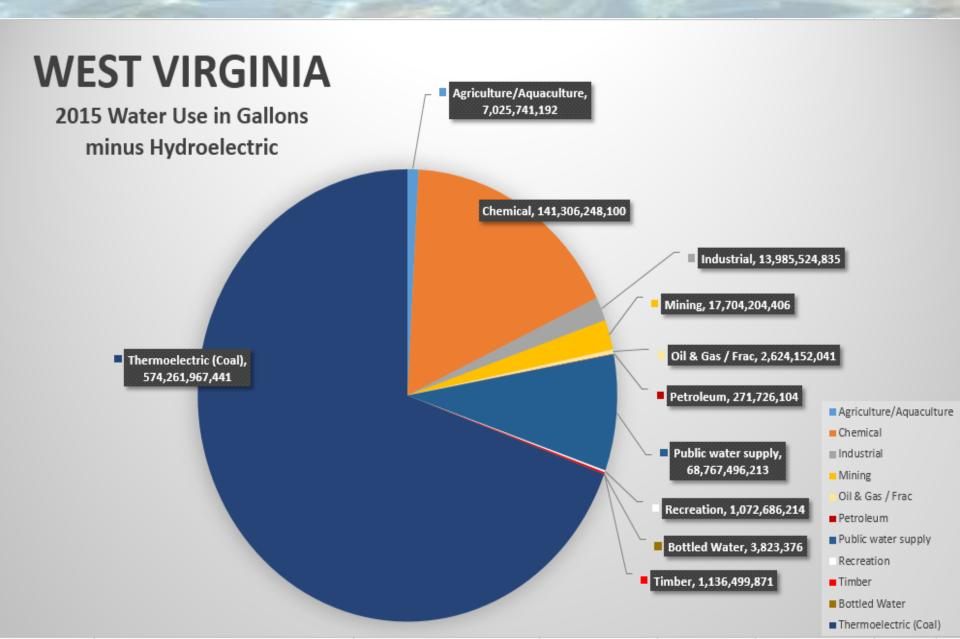
#### **Average Annual Precipitation Map**



## Large Quantity Users (LQU) Survey now collected on-line

- During 2015 we abandoned the out of date Paper LQU Survey and utilized the DEP Electronic Submission System to allow the LQU's to report their total water usage and other required information on-line.
- This system has proved to be more efficient, easier to use and has been well received by the LQU community.

#### 2015 LQU Water Use



#### 2015 LQU Water Use

REPORTING_YEAR	FACILITY_TYPE_DESC	Total Gallons	
2015	Agriculture/Aquaculture	7,025,741,192	
2015	Chemical	141,306,248,100	
2015	Industrial	13,985,524,835	
2015	Mining	17,704,204,406	
2015	Oil & Gas / Frack	2,624,152,041	
2015	Petroleum	271,726,104	
2015	Public water supply	68,767,496,213	
2015	Recreation	1,072,686,214	
2015	Timber	1,136,499,871	
2015	Thermoelectric (Coal)	574,261,967,441	
2015	Hydroelectric	132,142,618,278,591	

Total Gallons Withdrawn 2015	828,160,069,793
Total Gallons Consumed 2015	64,188,679,585
Consumptive Use	7.5%
Consumptive Use (-Thermoelectric)	5.8%

#### 2015 WV Bottled Water in Gal/year



SWEET SPRINGS VALLEY WATER COMPANY	1,700,000
BERKELEY CLUB BEVERAGES INC.	743,376
GREEN ACRES REGIONAL CENTER INC	800,000
UNITED DAIRY, INC. (CHARLESTON)	364,000
WEST VIRGINIA PRIDE OF THE MOUNTAINS CO	200,000
CAPON SPRINGS & FARMS, INC.	16,000

Total 3,823,376

Allegheny Lodge Enterprises, LLC is Closed.

Tyler Mountain Water now bottled in Oakland PA.





## New O&G Fracture Water Database

 Capture actual monthly water withdrawal totals from each unique withdrawal location

 Alleviate redundancy to increase reporting compliance. O&G operators are already required to submit some data to fracfocus.org

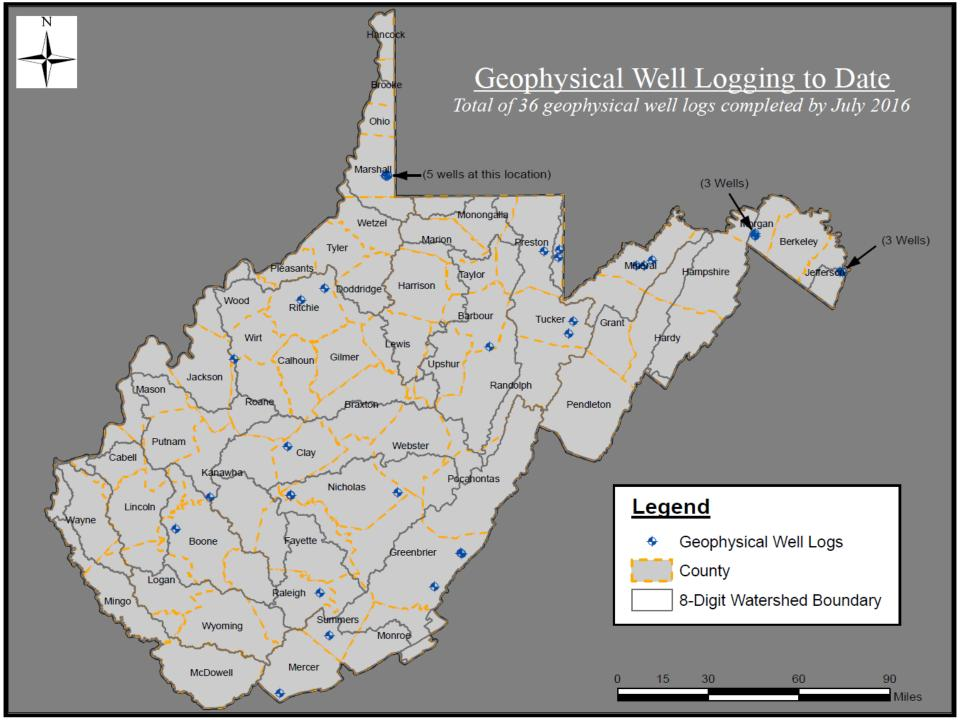
Data will be available on calendar year 2016

## Horizontal Well Water Management Plans (WMP's)

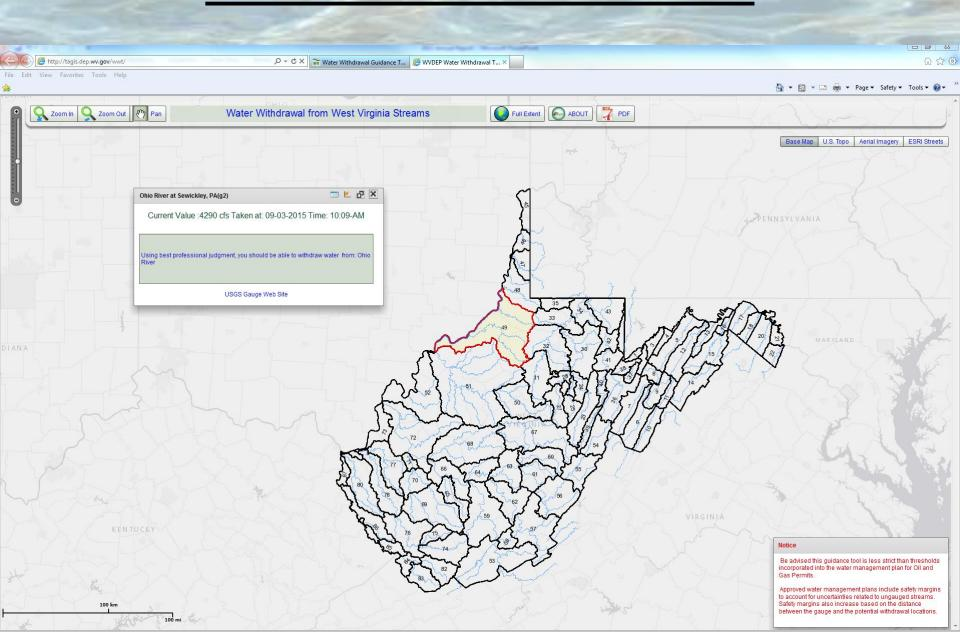
- In 2015, this Section reviewed and approved 114
   Unique WMP's, which included 582 individual wells.
  - 88 unique WMP's for 469 wells in 2014
- 60 WMP's were modifications to existing WMP's in 2015.
  - 36 modifications in 2014
- Totals for 2016 are expected to be about the same as 2015.

#### Other Projects and Studies Underway

- Geophysical Well Logging Groundwater Aquifer Study
- Consumptive Use Study
- Mine Pool Study location, quantity, quality and sustainability
- Aboveground Storage Tank
  - ZCC, ZPC and SWPA's
  - Extensive coordination with BPH
- Water Conservation Award went to Highland Hospital who Recycles 700,000 gallons of Laundry Water per year.
- Stream Time of Travel Study (contemplated)

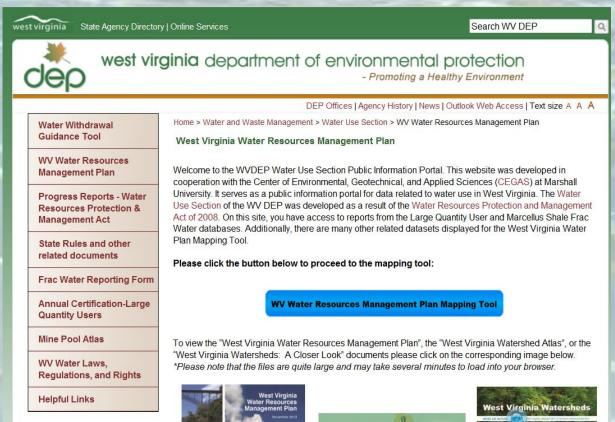


#### Water Withdrawal Tool




#### **WVWRMP** Mapping Tool

#### Google search: wwwaterplan and click the Blue Button







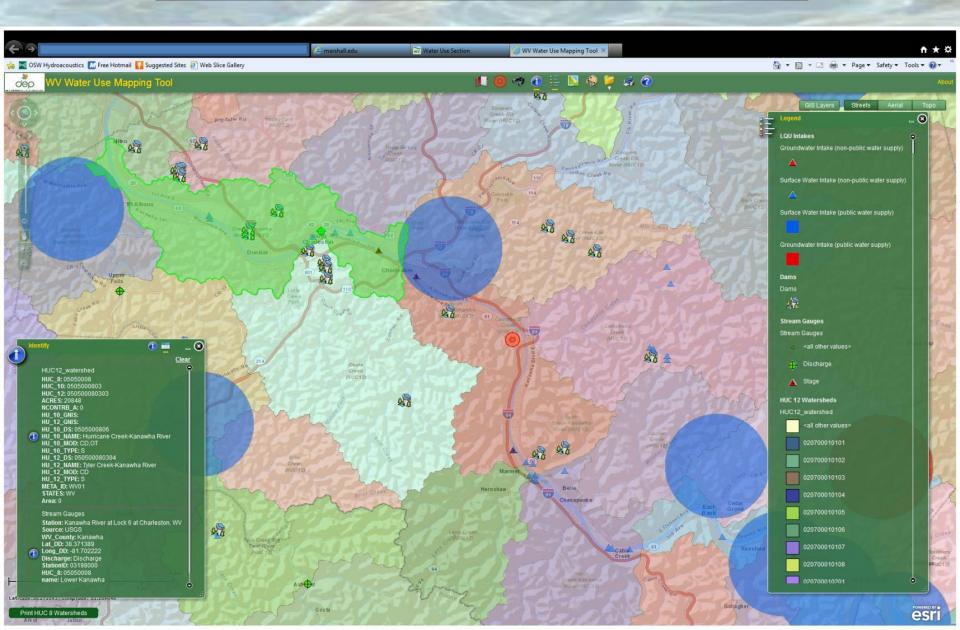


Filetype: PDF (45 MB)

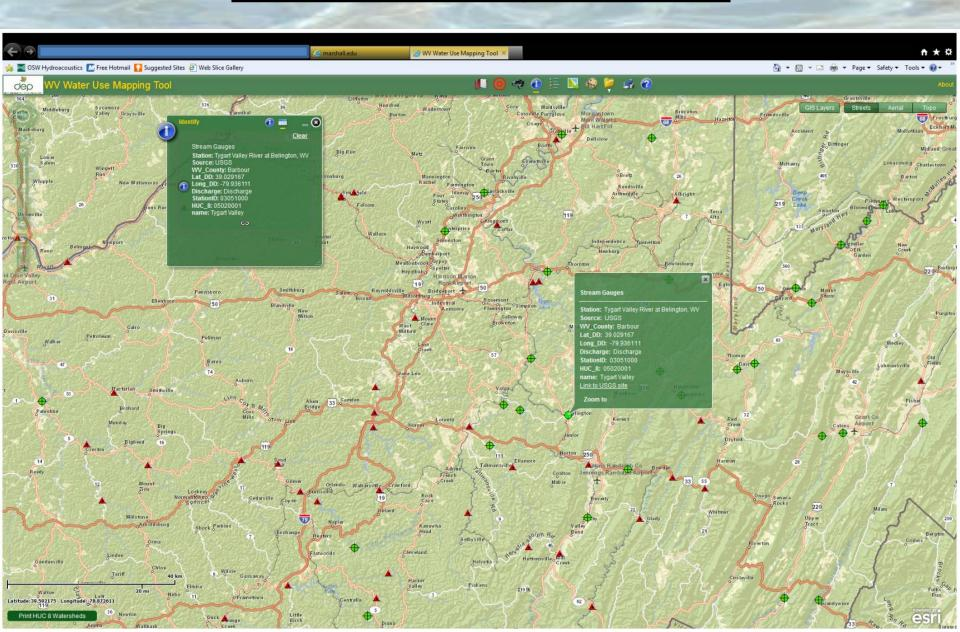
Link to Watershed Maps

Filetype: PDF (30 MB)

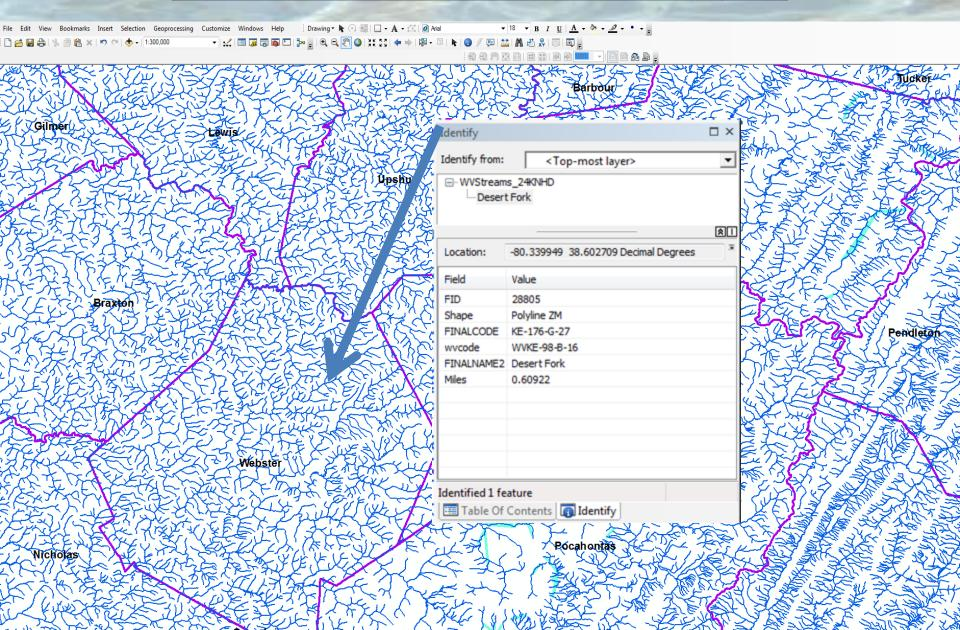
#### Overlap multiple GIS Layers



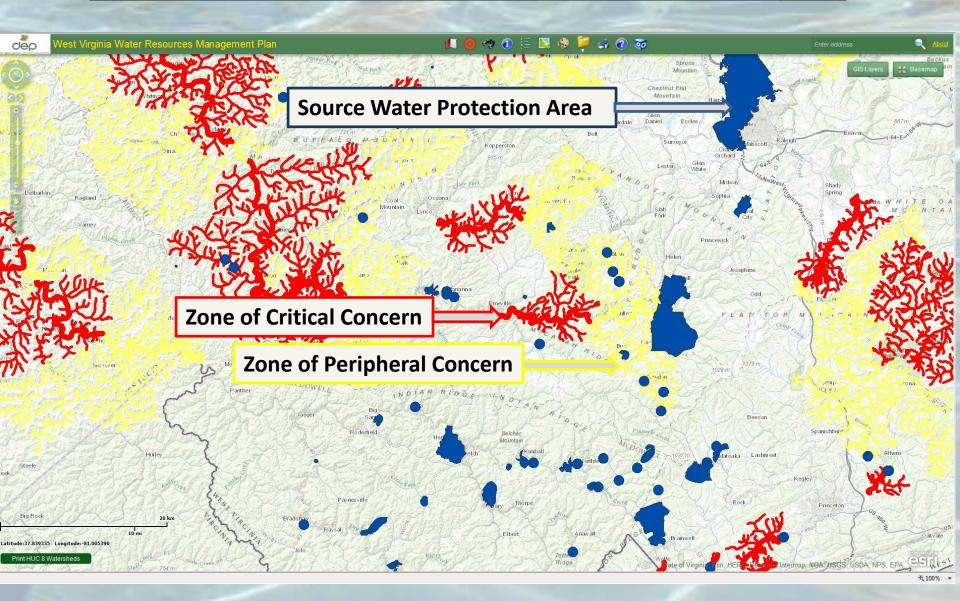
#### Stream Gauge Layers



#### New NHD24 Stream Layer



### DHHR ZCC, ZPC and SWPA Layer



Climate Features Climate Features.zip Downloadable County County.zip Dams shape files are Dams.zip Demographics Demographics.zip available for EcoRegions EcoRegions.zip Geology Type individuals, Geology Type.zip Groundwater Groundwater.zip companies, Groundwater Monitoring Groundwater Monitoring.zip consultants and Industrial Industrial.zip Land Features economic Landcover Landcover.zip Layouts development LQU intakes buffer LOU intakes buffer.zip New folder professionals. NHD Streams NHD Streams.zip NPDES NPDES.zip OG Wells WMAS OG Wells WMAS.zip Precipitation

Rivers.zip Springs Springs.zip Stream Gauges Stream Gauges.zip Surface Water Surface Water.zip SWAP SWAP.zip Temperature Temperature.zip Tier3 Tier3.zip Watershed HUC06 Watershed HUC06.zip Watershed HUC08 Watershed HUC08.zip Watershed HUC10 Watershed HUC10.zip Watershed HUC12

Watershed HUC12.zip

Wetlands

Wetlands.zip

WV Watersheds

Precipitation.zip

PublicLandsBvDNR

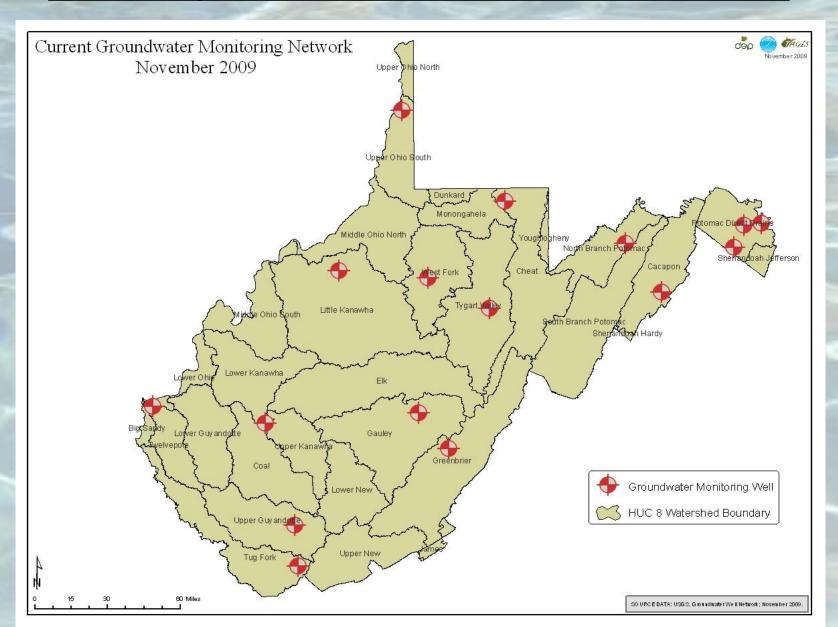
Regions

Rivers

#### Stream Gage Funding

- It costs about 2.9 million per year to fully fund our states stream gage network.
- The cost is currently supported by five four state agencies, the ACoE, the USGS and some private industries.
- The four state agencies contribute \$282,000 to fund the core gaging network.
- DNR, DEP and BPH worked hard to plug the WVCA 125k funding gap.
- Although 2017 Funding has been secured, is was only due to significant effort. Every year is a funding challenge.
- All of our water resource science and web tools are dependent on data collected by this Stream Gaging network.

## GW Monitoring Network Funded by DEP's GW Section and Federal Match



#### Water Rights On the Potomac River

BRIAN E. FROSH Attorney General



#### STATE OF MARYLAND OFFICE OF THE ATTORNEY GENERAL

FACSIMILE NO.

ELIZABETH F. HARRIS Chief Deputy Attorney General

CAROLYN QUATTROCKI Deputy Attorney General

DONNA HILL STATON Deputy Attorney General

WRITTER'S DIRECT DIAL NO.

November 22, 2016

The Honorable Patrick Morrisey Office of the Attorney General State Capitol Complex Building 1, Room E-26 Charleston, WV 25305

Dear Attorney General Morrisey:

We are writing in response to your letter concerning West Virginia's water withdrawals from the Potomac River. Maryland officials have long acknowledged that West Virginia has the same rights on the Potomac River as those described by the Supreme Court in Virginia v. Maryland. Since that case was decided in 2003, the Maryland Department of the Environment

## QUESTIONS?





WV department of environmental protection

-Promoting a healthy environment